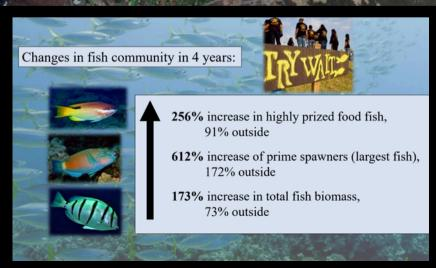
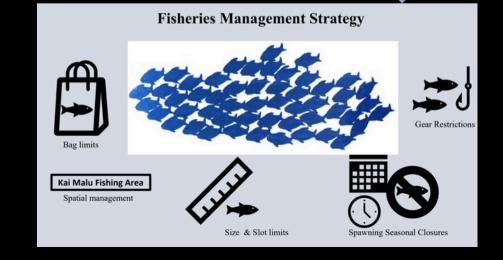
Ka'ūpūlehu Foundation

IMPACT REPORT 2022 TNC Dive Surveys 163 surveys completed Completed • 2022 7 divers Marine Reserve 14 days: Aug-Sept 2022 Food for the communities beyond the reserve is aided by the spillover research, which had an influence up to 0.5 miles from the reserve.

TRY WAIT

Plans for a fisheries management plan at the conclusion of Try Wait are now being written and approved by seven KMLAC members using FishPath to evaluate data.





HO'OLA KA MAKANA'A

EVERY YEAR, THE ENTIRE 76 ACRES
ARE EXAMINED FOR PLANT
DEVELOPMENT AND IDENTIFICATION
OF HEALTHY KEIKI GROWTH. WITH
THE HELP OF OAHU STUDENTS, HFI
SURVEYED PERMANENT PLOTS THIS
YEAR BASED ON THE SURVEY FROM
THE PREVIOUS YEAR. IN THEIR LAB,
DATA COLLECTED WERE EXAMINED
FOR HFI.

THE HALAPEPE SURVEY AND ANALYSIS ARE EXPECTED TO BE RELEASED SHORTLY. THEY SAW THAT THE HALAPEPE KEIKI WERE NOT COMING OUT AS FAST AS THEY HAD EXPECTED. HFI PLANS TO SPREAD THE HALAPEPE SEEDS IN ORDER TO ENCOURAGE THE GROWTH AND ABUNDANCE OF THE PLANT IN KA'ŪPŪLEHU.

SLOWLY REOPENED FOREST EVENTS TO HOST IN-PERSON

THE WEBSITE IS
CURRENTLY BEING
EXPANDED AND
IMPROVED TO INCLUDE
INFORMATION, IMAGES,
AND VIDEOS IN A SINGLE,
EASILY ACCESSIBLE SPOT
FOR EVERYONE TO
UTILIZE FOR LEARNING.

HFI arranged a Mother's Day celebration for community members who have ties to Ka'ūpūehu. During Uncle Keoki's musical performances, locals had the opportunity to share their love and memories of the place.


ULUHA'O O HUALĀLAI

Workshops included gathering of plant resources, interviews with guest practitioners, and documentation of dye-making techniques, colors, results of mordants used.

HOSTED
6 DYE
WORKSHOPS
IN
KA'ŪPŪLEHU



Developed a dye-making and staining technique that was used at workshops specific to materials found in Kaʻūpūlehu





DURING COVID, NKW PRODUCED PORTABLE KITS FEATURING IMAGES OF THE KĪ PŌHAKU AND A STAR COMPASS. THIS MAKES IT POSSIBLE TO CONTINUE OUTREACH AND EDUCATIONAL OPPORTUNITIES IN THE COMMUNITY. ALMOST LIKE A GAME, THE IDEA IS TO ARRANGE IT ON A TABLE AND MATCH THE LOCATIONS OF THE STAR NAMES.

IN 1996 NKW INSTALLED A KÜKULU O KA LANI (HAWAIIAN STAR COMPASS) AND HALAU WA'A (CANOE SHED) ALONG THE SHORELINE AT KŪKI'O. A FEW YEARS AGO THE HĀLAU Wa'a and compass were moved to Kalaemano to join THE OTHER FACILITIES AT THE KA'UPULEHU CULTURAL CENTER. THERE NKW HELPS TO HIGHLIGHT THE TRADITIONS OF THE KA'UPULEHU FAMILIES AND OF OUR SAILING HERITAGE THAT ARE DEPICTED IN THE FAMOUS PETROGLYPHS OF THE AREA.

THE NEXT STEP IS TO DEVELOP A VIRTUAL TOUR THAT SHOWS THE STAR COMPASS AND THE SURROUNDING WAHI PANA THROUGH ITS PERSPECTIVE. A MIX OF INTERACTIVE ONLINE ACTIVITIES AND VIDEOS WILL BE USED TO ACHIEVE THIS.

AS OF SEPTEMBER 2022,
HULIAUAPA'A BEGAN
WORKING ON THE
KA'ŪPŪLEHU AHUPUA'A
RESOURCES PROJECT

HULIAUAPA'A

CONTACTS MANAGEMENT:

• DEVELOPED AND
SHARED A WORKSHOP
CONTACTS LIST WITH
KA'ŪPŪLEHU
FOUNDATION TO HELP
IDENTIFY INVITEES FOR
THE WORKSHOP.

RESOURCE & RESEARCH:

- BEGAN COMPILING
 KA'ŪPŪLEHU-RELATED

 RESOURCES.
- CONNECTED WITH
 Ka'ŪPŪLEHU
 FOUNDATION TO GATHER
 ADDITIONAL MATERIALS.

WORKSHOP PLANNING:

HULIAUAPA'A DECIDED
 THEY WILL COORDINATE
 AND LEAD A
 PARTICIPATORY MAPPING
 EXERCISE WORKSHOP
 WITH THE COMMUNITY.

PROJECT TIMELINE:

• CREATED A DRAFT TIMELINE, DETAILING TASKS, ACTIVITIES, AND TENTATIVE DATES FOR THE IN-PERSON WORKSHOP.



